The majority of the following presentation is a flashback to 1967 prior to the widening of Broadway.

Most of the black and white photos were taken by Mike Dolan, a friend to HixNews. His photos are copyrighted.

Mike was kind enough to share his photos with the many Hicksville Alumni who are privy to the publication of HixNews.

Many thanks, Mike for your generosity in allowing all former students to remember Hicksville as it was before downtown was destroyed.

We will honor your request that no photos be copied or published anywhere other than in HixNews. Included are additional photos from various sources & years.



Broadway slightly south of Old Country Road.

Gus Reidlingers on the left with Botto Brothers Hardware in the background. Robert Chevrolet on right.

#### Old Country Road to the Left And Broadway Looking south on the Right



### Fast Forward Circa 2007





Broadway Looking south...E. Carl Street on left.

Corner house soon demolished for new Goldman Bros. building.

Old Country Road off in the distance.

### Old Goldman Brothers Site on the West Side of Broadway south of Carl Street. Mary's Luncheonette just past the tree






Marys Luncheonette (O'Shaughnessys) Across from where the new Goldman Brothers was being built. The building under the tree is the old Goldman Building.



### Mary & Dad in front Of Mary's Luncheonette

A Delivery to Mary's St Ignatius in Background





Goldman Brothers would eventually occupy the Site where the Reinhardt Hotel was standing.



Broadway looking north with Goldman Bros under construction.
Old Country Road runs left and right.





Broadway looking north at Cherry Street. Scheiners Drugs on left & St. Ignatius on right.



Dwyer's Inn on the corner of Broadway and West Cherry Street







**Broadway looking north at Nicholai Street** 

## Fast Forward Broadway looking north at Nicholai Street Circa 2007





West side of Broadway between Nicholai & Marie Streets





#### **Broadway Looking south at Nicholai Street**



#### **Broadway Looking south at Nicholai Street**





**Broadway Looking north at Marie Street** 



#### **Broadway looking south from Marie Street**









**Broadway looking south from Marie Street** 

### Flashback Broadway looking south from Marie Street Circa 1910





**Broadway looking south toward Marie Street From Herzog Place near elevated tracks.** 


# Flashback Broadway looking south from Herzog Place Hicksville marching band Circa 1945







...the elevated tracks at Herzog Place












Englert's Bakery on Northwest corner of Marie Street.
Whelan Drugs was on Northeast corner.
Next door to Englert's was the Sweet Shop.



## Flashback Check out the cars!!!





Whelan Drugs...



Looking East on Marie Street toward the Hicksville Movie Theater & Firehouse.





Newbridge Road and Marie Street looking east toward Broadway. Dalton Funeral Home now occupies the corner property.



Looking across Marie Street from the Trinity Lutheran parking lot.



Southwest corner Marie Street at Jerusalem Avenue



Marie Street heading west toward Newbridge Road.



Marie Street looking east toward Jerusalem Avenue. Trinity Lutheran Is visible in the left corner of the photograph.



...the end of Marie Street at Newbridge Road.



...West Marie & Newbridge



Newbridge Road with Duffy Avenue on the right. Marie Street up on the left.



...the ending section of old Newbridge Road looking from Marie Street.

The beginning of Duffy Avenue is where Golden Auto Body is shown.

That sure brought back some incredible memories. I remember learning to drive on Newbridge Road. Hope You All Enjoyed the presentation. **Buffalo Bob Casale** bufbob@juno.com